Cross border mobility map (WP3)



print map spring 2021



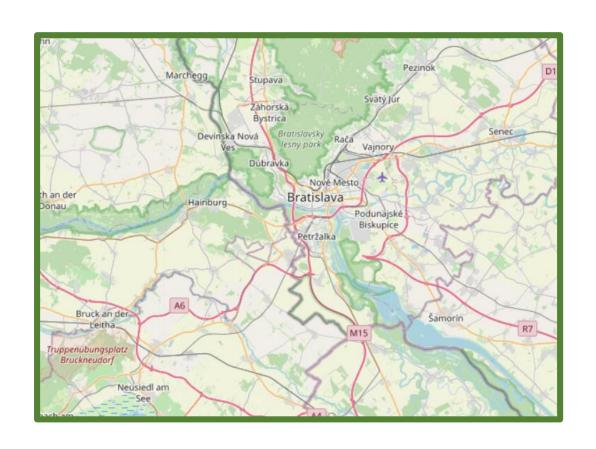


web based map

autumn 2021

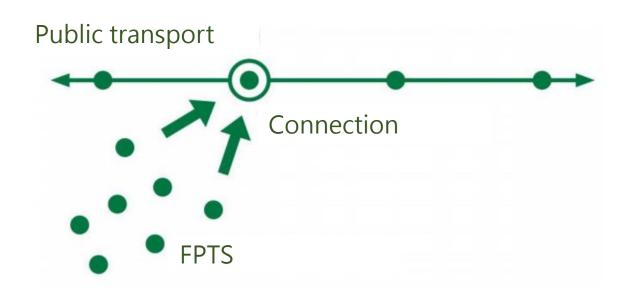
Cross border mobility map (WP3)

- Target group: local inhabitants and visitors
- **Content**: all kinds of clean mobility **and** points of interest (f.e. leisure activities)
- **Updates**: regularly
- Available: online widget, free for <u>all</u> organizations in AT and SK
- Languages: German, Slovakian, English



Flexible Public Transport Solution (WP4)

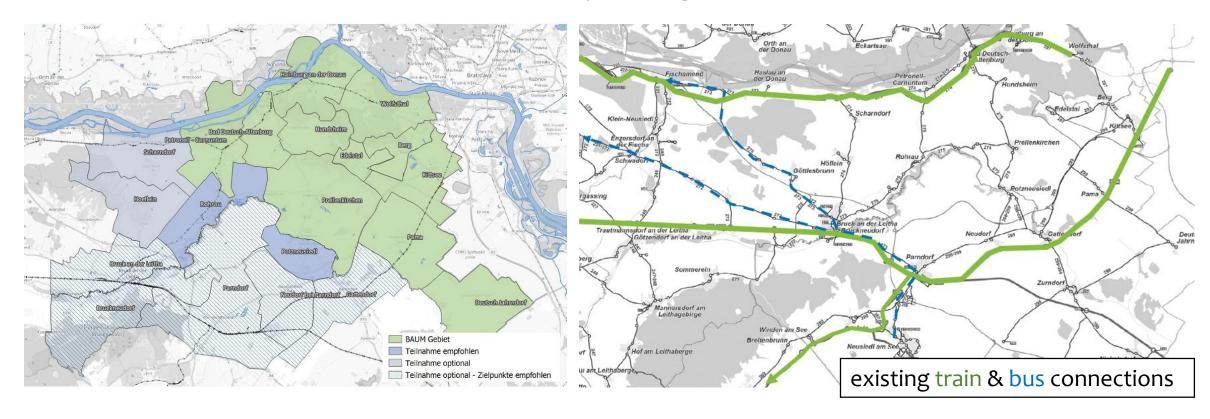
- Regional, demand driven shared taxi system that is intended to <u>complement</u> existing public transport
- For essential mobility needs of <u>all population groups</u>
- Connection to public transportation in Bratislava
- Cross-border: Burgenland and Lower Austria





Flexible Public Transport Solution (WP4)

Planned operating area



concept: autumn 2021